312/2 GEOGRAPHY Paper 2 MARCH/APRIL 2016 Time: 2³/₄ hours

MOKASA JOINT EXAMINATION

Kenya Certificate of Secondary Education 312/2 Paper 2 GEOGRAPHY

INSTRUCTIONS TO STUDENTS

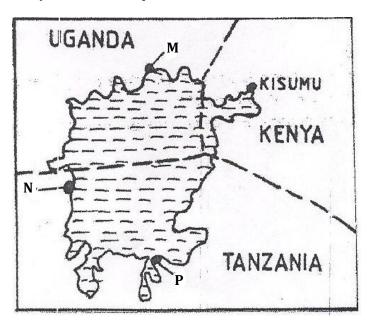
- This paper has **two** sections **A** and **B**
- Answer **ALL** the questions in section **A**. In section **B** answer questions **6** and any other **TWO** questions.

SECTION A

Answer **all** the questions in this section.

1.	(a)	Give <i>two</i> uses of soda ash.	(2 marks)
	(b)	State <i>three</i> ways in which mining derelicts can be rehabilitated.	(3 marks)
2.	(a)	Name <i>two</i> crops grown in Perkerra irrigation scheme.	(2 marks)
	(b)	State <i>three</i> physical factors that favoured the location of Mwea T scheme.	ebere irrigation (3 marks)
3.	(a)	Name <i>two</i> exotic breeds of dairy cattle reared in Kenya.	(2 marks)
	(b)	State <i>three</i> factors that favour dairy farming in Denmark.	(3 marks)
4.	(a)	Define wildlife.	(2 marks)
	(b)	State <i>three</i> reasons why it is necessary to conserve wildlife in Ke	nya. (3 marks)

5. Study the sketch map of Lake Victoria below and use it to answer question (a).



(a) Name the lake parts M, N and P.

(3 marks)


(b) State *two* advantages of using water transport.

(2 marks)

SECTION B

Answer question **6** and any other **TWO** questions from this section.

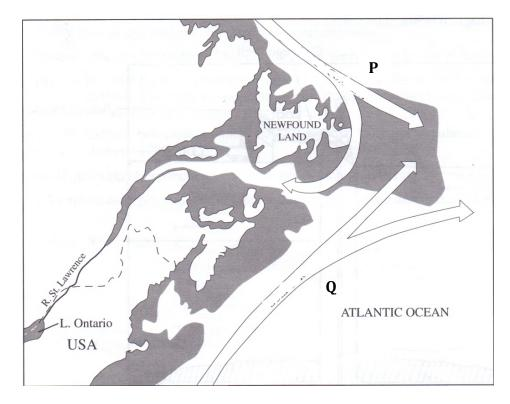
6. Study the photograph below and answer question (a).



	(a)	(1)	identify the type of photograph shown above.	(1 mark)		
		(ii)	Draw a rectangle measuring 15cm by 10cm to represent by the photograph.	the area covered (1 mark)		
		(iii)	On the rectangle, sketch and label <i>four</i> main features sho photograph.	wn on the (4 marks)		
		(iv)	Describe the nature of the landscape of the are represent photograph.	ed by the (3 marks)		
	(b)	Give t	three physical conditions that favour coffee growing in Ken	ya. (3 marks)		
	(c)	Expla	in <i>three</i> problems facing coffee in Kenya.	(6 marks)		
	(d)	Compare coffee growing in Kenya and Brazil under the following sub-headings.				
		•	Coffee growing areas.	(2 marks)		
		•	Soil	(2 marks)		
		•	Labour	(2 marks)		
7.	(a)	(i)	What is agro forestry?	(2 marks)		
		(ii)	Differentiate between indigenous and exotic forests.	(2 marks)		
		(iii)	Name <i>two</i> indigenous softwood trees species.	(2 marks)		
	(b)	(i)	Explain <i>three</i> factors that favour the growth of natural for slopes of Mt. Kenya.	rests on the (6 marks)		
		(ii)	State <i>four</i> factors that have led to the reduction of the are on the slope of Mt. Kenya.	ea under forest (4 marks)		
	(c)	Give differences in the exploitation of softwood forests in Kenya and Canada under the following headings.				
		(i)	Tree species	(2 marks)		
		(ii)	Problems facing forestry.	(2 marks)		
	(d)	Form four students in a school carried out a field study on forestry within their county.				
		(i)	Give <i>three</i> reasons why a recconnaince was necessary fo	r field study. (3 marks)		

for free papers visit www.freekcsepastpapers.com

- (ii) State *two* advantages of using content Analysis in the study of forests. (2 marks)
- 8. (a) Define the term fishing. (2 marks)
 - (b) (i) Name *two* types of marine fish caught along the East African coast. (2 marks)
 - (c) Use the map of North-West Atlantic fishing ground to answer questions c(i).



- (i) Name the ocean currents marked **P** and **Q**. (2 marks)
- (ii) Explain *three* ways in which the convergence of ocean currents marked **P** and **Q** influence fishing. (6 marks)
- (d) (i) Describe how drifting method is used in fishing. (5 marks)
 - (ii) State *three* factors which are considered when choosing a fishing method. (3 marks)
 - (iii) State *three* problems which face fishing in Lake Turkana. (3 marks)
- (e) State *two* reasons why fish farming should be encouraged in Kenya. (2 marks)

for free papers visit www.freekcsepastpapers.com

9.	(a)	(i)	Give <i>two</i> renewable sources of energy.	(2 marks)
		(ii)	State <i>two</i> advantages of using uranium as a source of ener	gy. (2 marks)
	(b)	(i)	Apart from generating H.E.P, give <i>three</i> other benefits that from the construction of Masinga Dam.	t have resulted (3 marks)
		(ii)	Explain <i>four</i> physical factors that influence the location of electric power station.	a hydro- (8 marks)
	(c)	State t	(2 marks)	
	(d)	Explain <i>four</i> effects that the increase in oil prices has had on the Kenya.		economy of (8 marks)
10.	(a)	(i)	Distinguish between industry and industrialization.	(2 marks)
		(ii)	State <i>five</i> factors that have influenced industrial development	nent in Thika. (5 marks)
	(b)	(i)	Explain <i>three</i> reasons a government may have for influen location.	cing industrial (6 marks)
		(ii)	Explain <i>four</i> factors that have led to the rapid development automobile industries in Japan.	nt of (8 marks)