

Visit www.freekcsepastpapets.com **KAKAMEGA COUNTY JOINT EVALUATION TEST-2014** The Kenya Certificate of Secondary Education GEOGRAPHY Paper 2 2³/₄ hours


Instructions to candidates

- (a) This paper contains two sections: A and B.
- (b) Answer all the questions in section A.
- (c) Answer question **6** and any other **two** questions from section **B**.
- (d) All answers must be written in the answer booklet provided.
- (e) This paper consists of 6 printed pages.
- (f) Candidates should check the question paper to ascertain that all the pages are printed as indicated and that no questions are missing.



1. (a) Name **two** navigable rivers in Africa.

- (b) State **three** reasons why river transport is less developed in Africa.
- Jeloy Paget Paget Paget The diagram below shows a method of fishing. Use it to answer the questions that follow.



(2 marks)

(3 marks)

	(a) Identify the method of fishing shown in the diagram.	(1 mark)
	(b) Describe how the method is used to catch fish.	(4 marks)
3.	(a) Name two areas where gold is mined in the Republic of South Africa.	(2 marks)
	(b) State three contributions of gold mining to the economy of the Republic of South Africa.	(3 marks)
4.	(a) State three factors that have promoted the establishment of national parks in Kenya.	(3 marks)
	(b) Apart from establishment of game reserves and national parks, give two other methods of	f wildlife
	conservation in Kenya.	(2 marks)
5.	(a) Define the term forestry.	(1 mark)
	(b) Give four functions of forests.	(4 marks)



Answer questions from this section.

6. The table below shows the values of Kenya's imports in million shillings between the years 2005 – 2009. Study it and use if to answer question (a)

	2005	2006	2007	2008	2009
Crude Petroleun	45, 954	47,005	45, 552	49, 081	46,197
Industrial Machinery	33, 516	35, 556	37, 137	41, 772	38,993
Road Motor Vehicles	24, 361	22,351	19, 753	21, 268	17,627
Pharmaceuticals	11, 607	15, 123	19, 359	13, 045	15, 789

for More

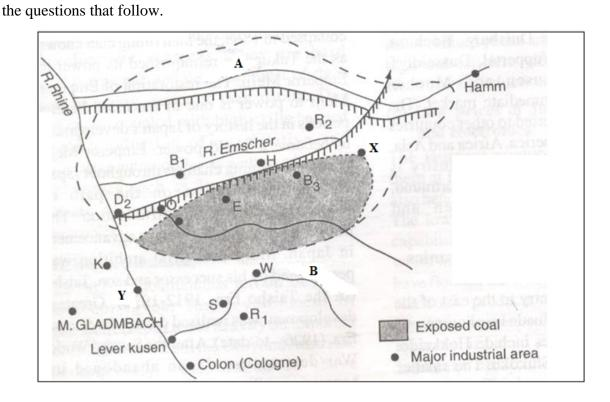
- (a) (i) Using a vertical scale of 1cm to represent Kshs 5 billion, draw a comparative line graph to represent the above information. (8 marks) (ii) Other than comparative line graphs, name one other statistical methods that can be used to
 - represent the above data. (1 mark)

(6 marks)

(b) Explain three measures that can be used to correct the unfavourable balance of trade in Kenya

		· · · · · ·
(c) (i)	Give two factors that promote internal trade in Kenya.	(2 marks)
(ii)	State three problems facing internal trade in Kenya.	(3 marks)
(d) (i)	Name two trading blocs in Africa of which Kenya is a member.	(2 marks)
(ii)	State three benefits of trading blocs to the economies of African countries.	(3 marks)

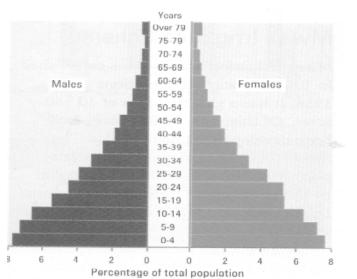
	Define the following terms. • A factory • Industrialization	
	aper4	
	at the	
7. (a) (i)	Define the following terms.	
	• A factory	(1 mark)
	• Industrialization , ⁵⁷	(1 mark)
(ii)	Give three reasons why the government of Kenya encourages industrialization in th	e country.
	J ^{1E¹}	(3 marks)
(b) (i)	Name two products of cottage industry in Kenya	(2 marks)
(ii)) State three characteristics of the cottage industry in India	(3 marks)
(c) (i)	Five two reasons why primary industries are located close to the raw materials.	(2 marks)
L CEP	Name three examples of secondary industries in Kenya.	(3 marks)
(ft) The	e diagram below is a map of the Ruhr Industrial region of Germany. Study it and use i	t to answer
FOT NOTE FLEED The	questions that follow.	
MOT	ted intellections in a contraction of the second	
\$ ⁰	A A A A A A A A A A A A A A A A A A A	
	Provide the Hamm	



- Name the rivers labeled **A** and **B** (2 marks) (i)
- (2 marks) (ii) Name the industrial areas marked **X** and **Y**
- (iii) Explain three factors that led to the development of Iron and Steel industries in the Ruhr region of Germany. (6 marks)

	(a) (i) Define the term transhumance, $p_{a}^{2a} t_{a}^{2a} t_{b}^{2a} t_{5}^{2a}$	
	o ^{aper5}	
8.	(a) (i) Define the term transhumance $e^{a^{2}t^{2}}$	(2 marks)
	(ii) State four characteristics of nomadic pastoralism.	(4 marks)
	(b) (i) Name three dairy breeds kept in Kenya.	(3 marks)
	(ii) Explain four conditions favouring dairy farming in the Kenyan highlands.	(8 marks)
	(c) (i) State four limitations of beef farming in Kenya.	(4 marks)
	(ii) Give four similarities between beef farming in Kenya and Argentina.	(4 marks)
9.	(a) (i) Name two primary sources of population data other than census.	(2 marks)
	State three reasons why a country should conduct regular censuses.	(3 marks)
	(B) Explain how the following factors influence population distribution	
¢ v	(i) Climate	(3 marks)
FOT NOTE F	(ii) Industrialization	(2 marks)
\$ ⁰ ^Y	(c) Figure below shows the age – sex pyramid of a given country. Use it to answer the	equestions

(c) Figure below shows the age – sex pyramid of a given country. Use it to answer the questions that follow.



- (i) State four characteristics of the population represented in the age – sex pyramid. (4 marks)
- (ii) What type of country is likely to be associated with the above age – sex pyramid? (1 mark)
- (iii) State two advantages of using age – sex pyramids in representing population data (2 marks)
- (d) Explain **four** problems of overpopulation in developing countries. (8 marks)

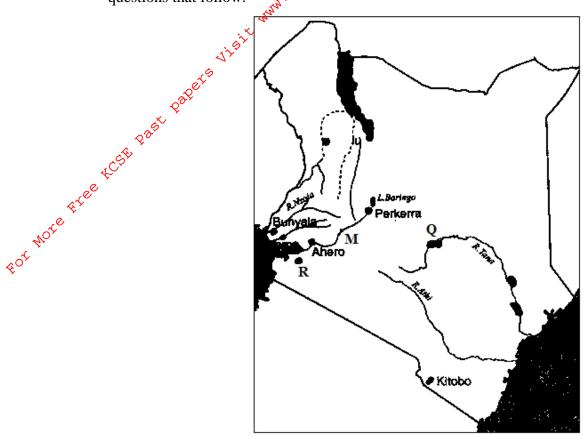
10. (a) (i) Define the term land reclamation

(1 mark)

© 2014 KAKAMEGA COUNTY ACADEMIC COMMITTEE

(ii) State **four** benefits that have regarted from the reclamation of Yala swamp. (4 marks)

(b) The diagram below shows the distribution of irrigation schemes in Kenya. Use it to answer the questions that follow.



(i)	Name the irrigation schemes labeled \mathbf{Q} and \mathbf{R} .	(2marks)
(ii)	Name the river marked M	(1 mark)
(iii)	Explain four physical factors that favoured the establishment Perkerra Irrigation Scheme	
		(8 marks)
(c) State four problems facing irrigation farming in Kenya. (4 marks		
(d) (i)	What is a polder?	(1 mark)
(ii)	Give two differences between land reclamation in Kenya and Netherlands	(4 marks)

© 2014 KAKAMEGA COUNTY ACADEMIC COMMITTEE