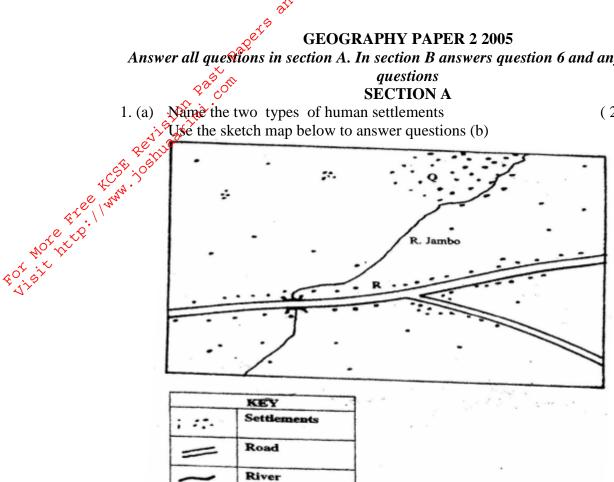
GEOGRAPHY PAPER 2 2005

Answer all questions in section A. In section B answers question 6 and any other two

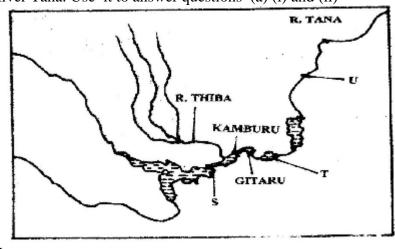
(2 mks)



(b) Identify the settlement pattern marked Q and R (2 mks)

2. (a) State three characteristics of Jua Kali industries in Kenya (3 mks) (b) Give three problems facing the Jua Kali Industries in Kenya (3 mks)

3. The Sketch map below shows Hydro- Electric Power (H.E.P) stations along the River Tana. Use it to answer questions (a) (i) and (ii)



The H.E.P station marked S and T (i)

(2 mks)

(ii) The proposed H.E.P station marked U

- (1 mk)
- Apart from water. Give two renewable sources of industries energy

(2mks)

- State four ways in which drought affects the agricultural sector in Kenya
 - (4 mks)
- (4 mks)
- (a) Give three conditions that are necessary for bee keeping (b) State three reasons why the government of (b) State three reasons why the government of Kenya is encouraging bee keeping in the country

(3 mks)

SECTION B

Answer question 6 and any other two questions in this section

6. The table below shows the approximation of four districts in central province in 1999. Use it to answer question (a)

POPULATION FOR DISTRICTS IN CENTRAL PROVINCE

DISTRICT	POPULATION
Murang'a	350,000
Maragua	390,000
Nyandarua	470,000
Thika	650,000
Total	1,860,000

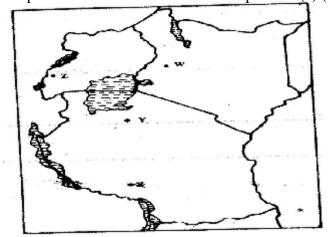
- Suggest two possible reasons why the population of Thika is higher than (a) (i) that of Murang'a (2mks)
 - Using a radius of 5 cm, draw a pie chart to represent the data above(9mks) (ii)
 - A part from pie charts, name two other statistical methods that can be (iii) used to represent the data in the table. (2mks)
- b) i) Give three advantages of using a pie chart to represent data (3mks)
 - ii) State three reasons why it is necessary for a country to carry our population census. (3mks)
- c) Explain how the following factors have led to the population increase in Kenya.
 - Early marriages i)

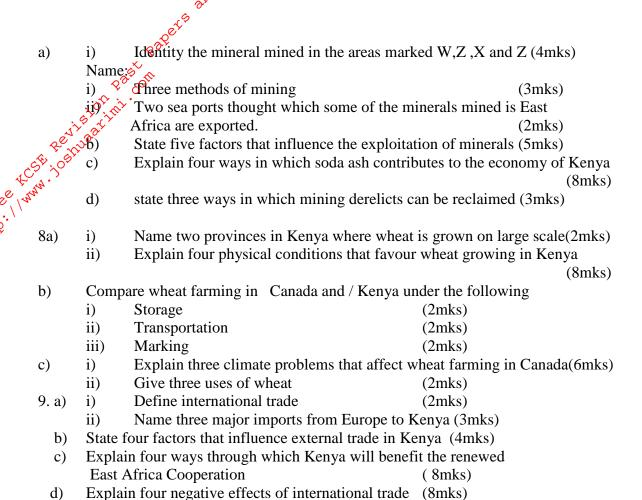
(2mks)

- ii) Improved medical facilities
- (2 mks)

Cultural beliefs iii)

- (2mks)
- 7. Use the map of East Africa below to answer question (a) (i)





d)