Visit www. Ereekcsepastpapers. com 312/1 **GEOGRAPHY** Paper 1 July 2014 2 ¾ Hours

## NAKURU DISTRICT SEC. SCHOOLS K.C.S.E TRIAL **EXAMINATIONS-2014**

Kenya Certificate of Secondary Education (K.C.S.E)

For More Free Kosh Past **GEOGRAPHY** 

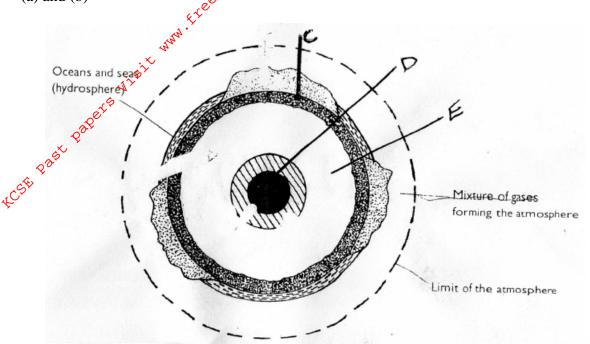
July 2014 2 ¾ Hours

### **INSTRUCTIONS TO CANDIDATES**

- a) This paper consists of TWO Sections A and B.
- b) Answer all questions in section A.
- c) Answer 6 and any other TWO questions from section B.
- d) All questions must be written in the answer sheets provided
- e) This paper consists of **5** printed pages.
- f) Candidates should check the question papers to ensure that all pages are printed as indicated and no questions are missing.

# SECTION A ANSWER ALL THE QUESTIONS IN THIS SECTION

1. Study the diagram below showing the Internal Structure of the earth and answer question (a) and (b)



(a) Name the parts marked **C** and **D** 

(2 marks)

(b) State three characteristics of parts marked **E** 

(3 marks)

2. Describe the origin of continents according to the theory of Continental Drift

(5 marks)

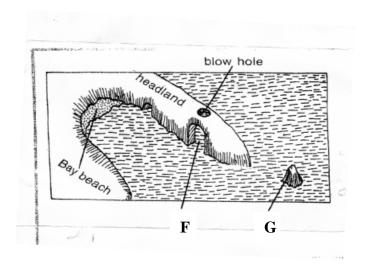
3. (a) Give three processes that lead to the formation of Lakes.

(3 marks)

(b) Apart from Lake Magadi, name two other lakes within the Rift Valley in Kenya that have high levels of salinity.

(2 marks)

4. The diagram below shows erosional features of the waves at the coast. Use it to answer question (a)



(a) Identify the features marked **F** and **G**.

(2 marks)

- (b) Give three submerged upland coasts of the coasts of th (3 marks)
- 5. (a) Distinguish between soil profile and soil catena (2 marks)
  - (b) Give three soil forming processes. (3 marks)

## **SECTION B** Answer question 6 and any other questions from this section.

- 6. Study the mass of Karatina (1:50,000) sheet 121/3 provided and answer the following questions.
  - (a) (i) Give the latitudinal extent of the area covered by the map.

(2marks)

(ii) Identify two districts represented in the area covered by the map.

(2 marks)

(in) Convert the ratio scale used in the map to a statement scale.

(2marks)

(b)(i) Calculate the bearing of Kiriti school in grid square 9745 from a school in grid square 9451.

(2 marks)

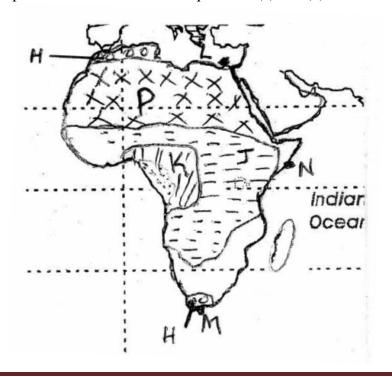
(2 marks)

- (ii) Measure the distance of an all weather road, bound surface from a junction in grid square 9247 to a junction at Gatei, grid square (9556)
- (c) Draw a rectangle measuring 15cm by 12cm to represent the area covered by the map.

(1 mark)

#### On it mark and name the following

- Karatina town (1mark)
- Tumutumu forest (1 mark)
- A hill at Tagwa (1 mark)
- A papyrus swamp (1 mark)
- (d) (i) Describe the distribution of settlement in the area covered by the map. (6marks)
  - (ii) Citing evidence from the maps, explain the factors favouring coffee farming in the area covered by the map. (4 marks)
- 7. Study the map of Africa provided below and answer questions (a) and (b)



&C(a)(i) Distinguish between faulting and folding (2 marks)

(ii) The rainguage

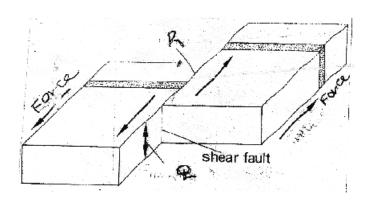
(ii) The following diagram shows a shear fault. Name the parts marked **Q** and **R**. (2 marks)

(3 marks)

(3 marks)

(3 marks)

(3 marks)



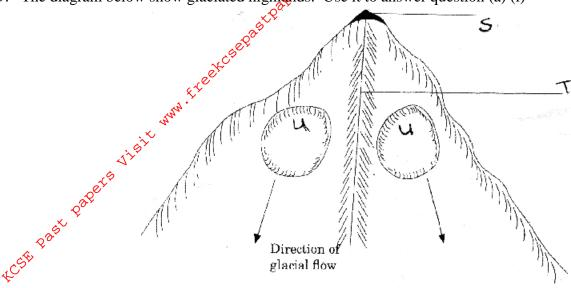
(iii) Apart from shear fault give three more types of faults

(ii) State three problems which they are likely to experience

(b) Describe how a fault block is formed (4 marks) (c) Explain four positive effects of faulting (8 marks) (d) Your class intends to carry out a field study on the floor of Gregory Rift. Valley (i) Which three volcanic features would they identify? (3 marks)

NAKURU DISTRICT SEC. SCHOOLS TRIAL EXAMINATION @ 2014 GEOGRAPHY PAPER 1 Page 4

9. The diagram below show glaciated highlands. Use it to answer question (a) (i)



(i) Name the features marked S,T, and U.

(3 marks)

(ii) Give three ice capped mountains in Africa,

(3 marks)

(b) (i) Draw a diagram showing a valley glacier.

(1 mark)

On it mark and name the position of the following types of moraines.

(3 marks)

- Lateral moraine
- Medial moraine
- Terminal moraine
- (ii) Using a diagram describe how a crag and tail is formed.

(7 marks)

(c) Explain four significance of glaciated landscape to human beings.

(8 marks)

10. (a)(i) Give four sources of underground water.

(4 marks)

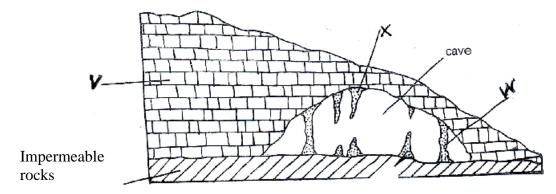
(ii) Which are the three zones of saturation below the earth surface.

(3 marks)

(b) State three conditions necessary for the formation of Karst landscape.

(3 marks)

(c) The diagram below shows underground features in a karst area. Use it to answer the questions (i) and (ii)



(i) Identify the features marked V and W

(2 marks)

(ii) Describe how feature marked X is formed

(5 marks)

(d) Explain four ways in which karst features influence human activities

(8 marks)