For Hore RA.

RACHUONYO SOUTH SUB-COUNTY JOINT EVALUATION EXAM

Kenya Certificate of Secondary Education (K.C.S.E.)

Geography Paper 1 2³⁄₄ Hours

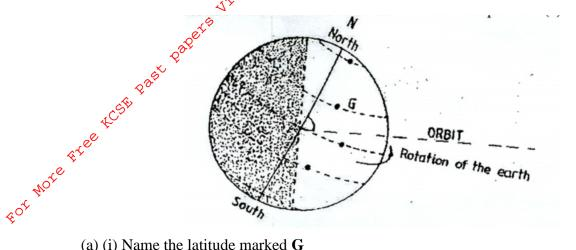
INSTRUCTIONS TO CANDIDATES

- This contains two sections A and B.
- Answer all questions in section A, In section B questions 6 and two other question.
- All answers must be written on booklet provided.

This paper consists of 4 printed pages. Candidates should check to ascertain that all pages are printed as indicated and that no questions are missing.

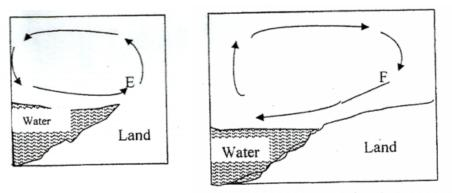
SECTION A Answer all questions in this section.

- 1. a) Give **three** examples of mechanically formed sedimentary rocks.
 - b) State **two** changes that occur in sedimentary rocks when they are subjected to intense heat and pressure. (2mks)
- 2. The diagram below represents the earth on its axis. Use it to answer question (a)



	(a) (i) Name the latitude marked G	(1 mk)
	(ii) What is the angle of inclination of the earth's axis from it orbit?	(1 mk)
	(b) State three ways that make the earth as a planet different from other planets	(3mks)
3.	(a)Name three external land forming processes that leads to the formation of lakes	(3mks)

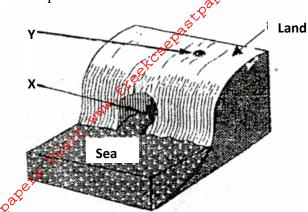
- (b) State **three** ways in which lakes influence the natural environment (3 mks)
- 4. The diagram below represents the flow of air current. Use them to answer question



(a) In your answer booklet, name the air current marked E and F
(2 mks)
(b) Give the reason why air cools as it rises
(2 mks)

(3mks)

The diagram below represents a coastal landform 5.



(a) Name the features marked \mathbf{X} and \mathbf{Y}

(b) State three conditions necessary for the formation of a sand spit.

(2mks) (3mks)

SECTIONS B

Answer questions 6 and any other two questions from this section.

	A ^C 2			
NOT	e the sections 6 and any other two questions from this section.			
40 [°]	<u>SECTIONS B</u>			
	Answer questions 6 and any other two questions from this section.			
6.				
	(a) (i) Give two methods used to show relief on the map	(2mks)		
	(ii) Give the names of the adjoining map sheets $120/4$ and $135/2$	(2mks)		
	(iii) Convert the map scale into a statement scale.	(1mk)		
	(iv) State the height of the highest point on the area covered by the map.	(2mks)		
	(v) Calculate the area of the forest in Kirinyaga District (give your answer in square kill			
		(2mks)		
	(b) (i) Name two human features found in grid square 8052	(1mk)		
	(iii) Draw a rectangle measuring 16cm by 12 cm to represent the area enclosed by			
	Easting's 97 to 05 and Northings 45 to 51	(1mk)		
	• On the rectangle mark and name the following features:			
	• The tree swamp	(1mk)		
	• The district boundary	(1mk)		
	• All weather road (bound surface) to Kirinyaga	(1mk)		
	(c) Describe the drainage of the area covered by the map	(4mks)		
	(d) Citing evidence from the map, explain three factors that influence the distribution of	· /		
	settlements in the area covered by the map.	(6mks)		
7.	. (a) (i) A part from the Rift Valley name two other relief features that were formed as a result			
	of faulting.	(2mks)		
	(ii) With the aid of a well labelled diagram, describe how a rift Valley is formed by tensio			
	forces.	(8mks)		
	(b) Explain four effects of faulting	(8mks)		
	(c) Students are planning to carry out a field study of an area affected by faluting.	<u> </u>		
	(i) State four reasons why it is important for the students to have a pre-visit of the area	(4mks)		
		```		

COTT		
(ii) One of the ways they would use to collect data is through direct observation. Give <b>three</b>		
disadvantages of direct observation in the study of such an area.	(3mks)	
	(Jiiks)	
8. (a) (i) What is glaciations?	(1mk)	
(ii) Give <b>three</b> differences between glacial trough and river valley	(3mks)	
	× /	
(b) (i) State <b>two</b> ice ages	(4mks)	
(ii) Describe <b>two</b> ways in which ice moves	(4mks)	
(c) (i) State <b>two</b> characteristics of a pyramid peak	(2mks)	
(ii) Name three types of Maraines	(3mks)	
(d) With a well fabeled diagrams, describe the processes involved in the formation of	of	
a corrie dake.	(6mks)	
(e) Outline four ways in which glaciated landscape is of negative significance to hu	uman activities.	
	(4mks)	
at e		
NOT		
y. (a) Describe now a river croaces its enamous by the ronowing process.	(2, 1)	
(i) Hydraulic action	(2mks)	
(ii) Abrasion	(2mks)	
(b) (i) Explain <b>three</b> factors that lead to rejuvenation of a river	(6mks)	
(ii) Describe the process of a river capture.	(6mks)	
(c) Some students carried out a field study on the feature found a long a river.		
(i) List <b>three</b> features formed as a result of river erosion.	(3mks)	
(ii) State <b>three</b> methods that students may have used to record their data	(2mks)	
(iii) Explain <b>two</b> ways in which features resulting from river deposition are of		
human activities.	(4mks)	
10. (a) (i) Differentiate between weathering and denudation	(2mks)	
(ii) State <b>three</b> factors that influence the rate at which weathering occur.	(3mks)	
(b) Explain how the following processes of weathering occur in arid areas.		
Crystal growth	(2mks)	
Expoliation	(2mks)	
Block disintegration	(2mks)	
Granular disintegration	(2mks)	
(c) (i) A part from soil creep, name <b>three</b> other types of slow –mass wasting	(3mks)	
(ii) State <b>three</b> causes of soil creep	(3mks)	
(d) Students from a school in Rachuonyo South sub county carried out a field study	on land slides.	
(i) Identify <b>two</b> ways they must have prepared for the filed study.	(2mks)	
(ii) Name <b>two</b> types of rapid mass movement they could have identified.	(2mks)	
(iii) State <b>two</b> effects of rapid- mass wasting they came across.	(2mks)	

(iii) State **two** effects of rapid- mass wasting they came across. (2mks)