Name:	•••••	Adm.	No

GEOGRAPHY TERM III TIME: 2 HOURS

INSTRUCTIONS TO CANDIDATES

- (a) Write your Name, Admission Number and Class in the space provided above.
- (b) Answer all the questions in the spaces provided.

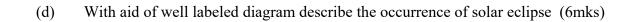
For tree papers visit. When the except as the papers com

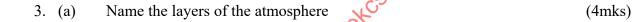
ANSWER ALL QUESTIONS ON SPACE PROVIDED

1. (a) State four reasons why its important to study geography (4mks)

- (2mks) (b) Mention branches of geography
- www.treekcsepastpapers.com 2. (a) Describe the solar system (2mks)
 - State the characteristics of the sun (b) (3mks)

The local time at station x 60^{0} w is 11.30a.m what is the time at station Y 37^{0} E (c) (2mks)





Amosphere acceptate that the state of the troposphere of the troposphere (b) (3mks)

4.	(a)	Name three forms of precipitation that commonly occur in Kenya	(3mks)
	(b)	What's Stevenson's Screen	(2mks)
		Mention instruments found in the stevensor's screen	
	(c)	Mention instruments found in the stevensor's screen	(2mks)
		Mention instruments found in the stevensor's screen Apart from water vapour, name other three substances that are suspended	
5.	(a)	Apart from water vapour, name other three substances that are suspended atmosphere	in the (3mks)
	(b)	Give two factors that are considered when classifying clouds	(2mks)

	(c)	State four proofs that the earth is Spherical	(4mks)
6.	(a)	Define statistics	(2mks)
0.			(211185)
		oers.com	
	(b)	State four methods used to collect statistical data	(4mks)
		State four methods used to collect statistical data, parties, commenced by the statistical data, commenced by the statistical data, commenced by the statistical data, commenced by the statistical da	
7.	(a)	Name types of field work	(2mks)
		Why is it necessary to carry a pre-visit in field work	
	(b)	Why is it necessary to carry a pre-visit in field work	(4mks)

8.	(a)	Define earth movement	(2mks)
	(b)	Identify two causes of earth movement	(2mks)
		is com	
	(c)	Name fold mountains found in the following countries	(3mks)
		Asici www.freek.cs	
		North America	
		Name fold mountains found in the following countries Asici North America South America South America	
	(d)	Other than Fold Mountains name other result and features of folding	(2mks)

(c) Through aid of diagrams explain how the rift valley was formed through tensional

forces (5mks)

9. (a)

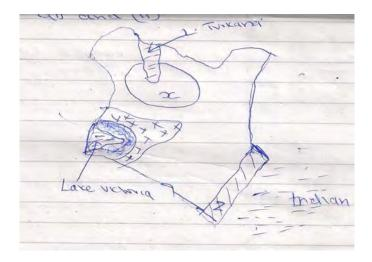
(2mks)

(b)

(4mks)

State factors influencing climate of a place

Map below The Map below shows climate regions of Kenya. use it to answer questions (c) below c(i) and (ii)



(c) (i)	Name the climatic regions marked x and y	(2mks)
(ii)	State four characteristics of the climatic region marked 2	(4mks)
	State four characteristics of the climatic region marked 2 What is a mineral Describe the following characteristics of minerals	
10. (a)	What is a mineral	(2mks)
(b)	Describe the following characteristics of minerals	
(i)	Lustre	(2mks)
(ii)	Colour	(2mks)
(c)	Name two examples of extrusive igneous	(2mks)

(b) Name intrusive features of volcanicity (3mks)

(c) Explain three ways in which volcanic features influence human activities (6mks)